AGUA HEDIONDA INTEGRATED WATERSHED MANAGEMENT PLAN: STREAM RESTORATION OPPORTUNITIES

APPENDIX A

OPPORTUNITY SITE PHOTOGRAPHS

SR1-1



SR1-2











SR2-1



SR2-2



SR2-3a – culvert outfall in 2008



SR2-3b – culvert outfall in 2004



SR2-4a – exposed sewer line in 2008



SR2-4b – exposed sewer line in 2005



SR2-5a



SR2-5b







SR2-6a



 $\underline{SR2-6b}-three\ months\ later$




SR2-7





SR5-1





SR6-1





SR6-3



SR6-4



SR6-5



SR6-6




SR6-7



SR7-1





SR8-1



SR8-2



SR8-3

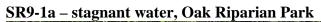


SR8-4



SR8-5







SR9-1b – stagnant water with algae, Oak Riparian Park





SR10-2



SR11-1





SR11-3





SR11-5



SR11-6





SW1-2



SW1-3



SW2-1 – storm drain



SW2-2 – storm drain outlet



SW2-3 – storm drain catch basin and commercial landscaping







SW3-1







SW4-1 – end of College Road



 $SW4-2-stormwater\ access\ below\ end\ of\ College\ Road$



SW4-3 – El Camino Real divider



SW5-1 – end of Cannon Road



SW5-2

